

FOUR OUTPACRCELS FOR SALE

Magnolia Commons

Cumming, GA 30040

Mike Cahalan

678.429.1990 mcahalan@**AtlantaLandGroup**.com

PROPERTY OVERVIEW

- +/- 11.82 Acres 7 Out Parcels
- Forsyth County
- o All Utilities Available Shared Detention
- Parcels delivered Pad Ready
- GA 20 expansion will increase from 26,000 CPD to an estimated 38,000 CPD
- Parcels are zoned CBD/General Commercial Use (restaurants, bank, retail, self storage, car wash, dog day care).



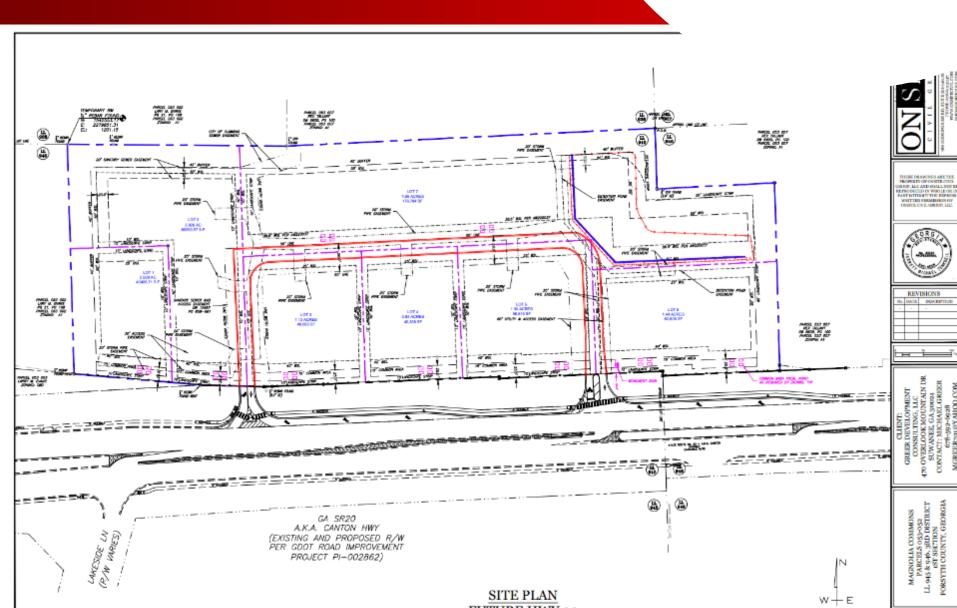


APPROVED SITE PLAN









PRICING



	Approx. Acreage	Price per Acre	Price	Ground Lease	Status
Parcel 1	1.656	\$564,614	\$935,000	n/a	Sold
Parcel 2	1.3	\$819,230	\$1,065,000	n/a	Sold
Parcel 3	1.13		\$1,500,000	Call for Pricing	Available
Parcel 4	0.93		\$1,250,000	Call for Pricing	Available
Parcel 5	1.3	\$1,230,769	\$1,600,000	n/a	Sold
Parcel 6	1.44	\$1,284,722	\$1,850,000	n/a	Sold
Parcel 7	4.06	\$738,916	\$3,000,000	n/a	Sold

Build To Suit Available

Ground Lease Available

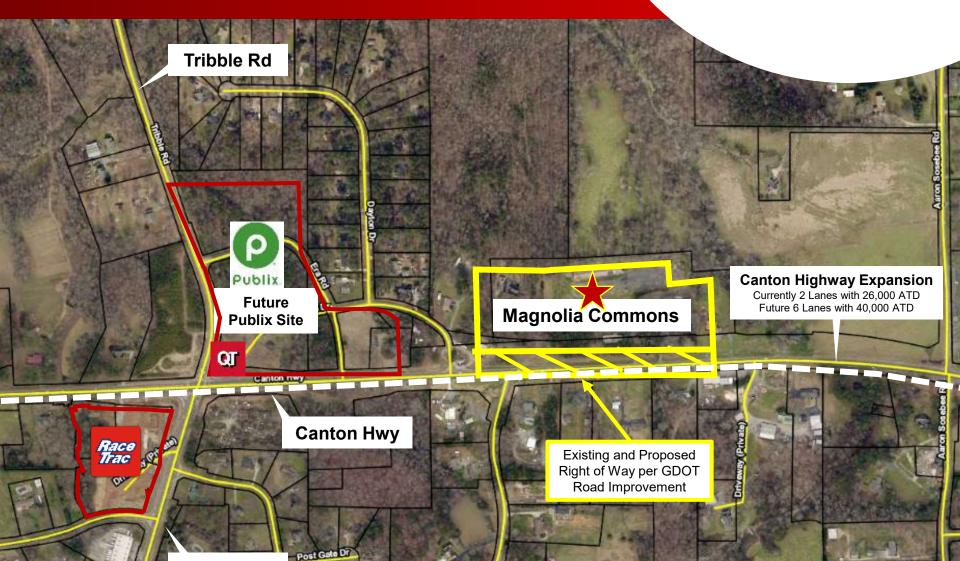
CLASS A CLIMATE CONTROLLED SELF-STORAGE Parcel 7 4.06 Acres **SOLD HIGH END CAR WASH** Parcel 2 Parcel 1 Parcel 6 1.3 Acres 1.656 Acres 1.44 Acres Parcel 5 Parcel 3 Parcel 4 **SOLD SOLD SOLD** 1.3 Acres **1.13 Acres** .93 Acres **SOLD AVAILABLE AVAILABLE**

NEIGHBORHOOD AERIAL

Post Rd







NEW PUBLIX SITE PLAN







TRIBBLE CROSSING 3530 Canton Highway – Cumming, GA 30040



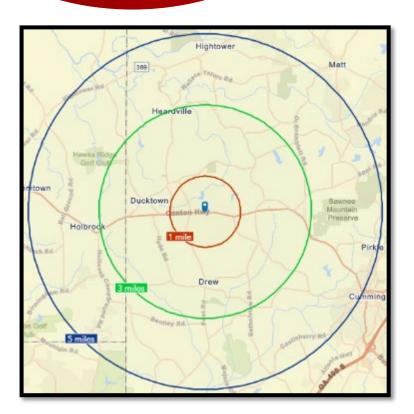
ROAD EXPANSION







Demographics Esri 2023





	Population	# of Households	Avg Household Income	Median Age
1 Mile	3,014	1,017	\$156,264	38
1-3 Miles	37,996	12,141	\$161,621	36
3-5 Miles	85,404	28,041	\$163,755	38

