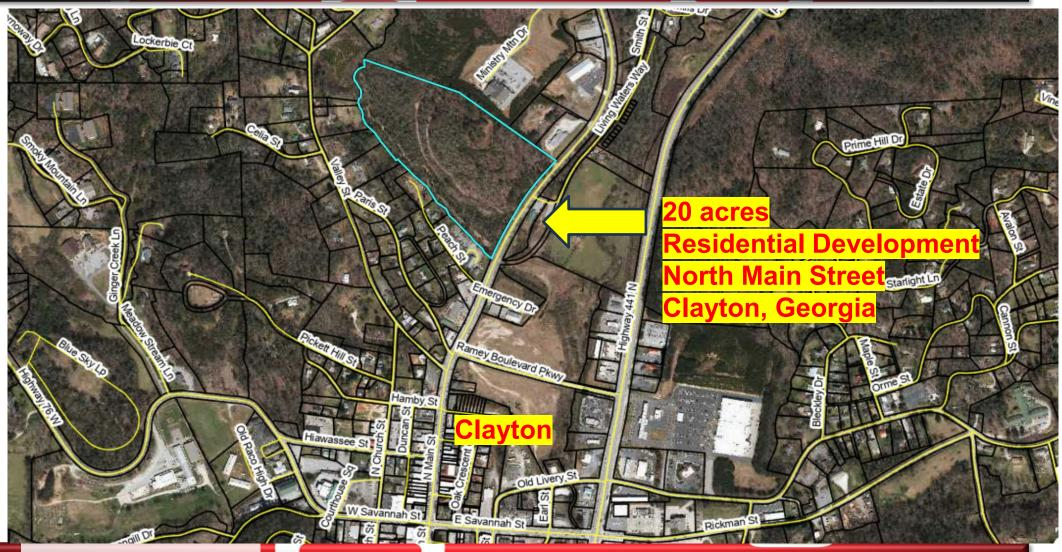
Atlanta Land Group





Mike Cahalan | 678.429.1990 mcahalan@AtlantaLandGroup.com

804 Town Blvd – Suite A 2040
Atlanta GA 30319



Executive Summary



- Clayton is a thriving mountain community with a number of new residents moving to live in the pristine and quiet North Georgia mountains.
- Tallulah Gorge is on the outskirts of the town with majestic views of the famous river gorge.
- Lake Burton and Lake Rabun are also a short drive from the area.
- The proposed site plan features 21 single family homes on the ridge overlooking the area and 45 cottage/cluster homes potential build to rent section of the tract.
- Rough graded roads are already in place for the development.
- The city is pro development with the fact that they will fund a TAD to help develop the site with roundabouts, crosswalks, sidewalks and antique fashioned street-lamps.



Property Overview



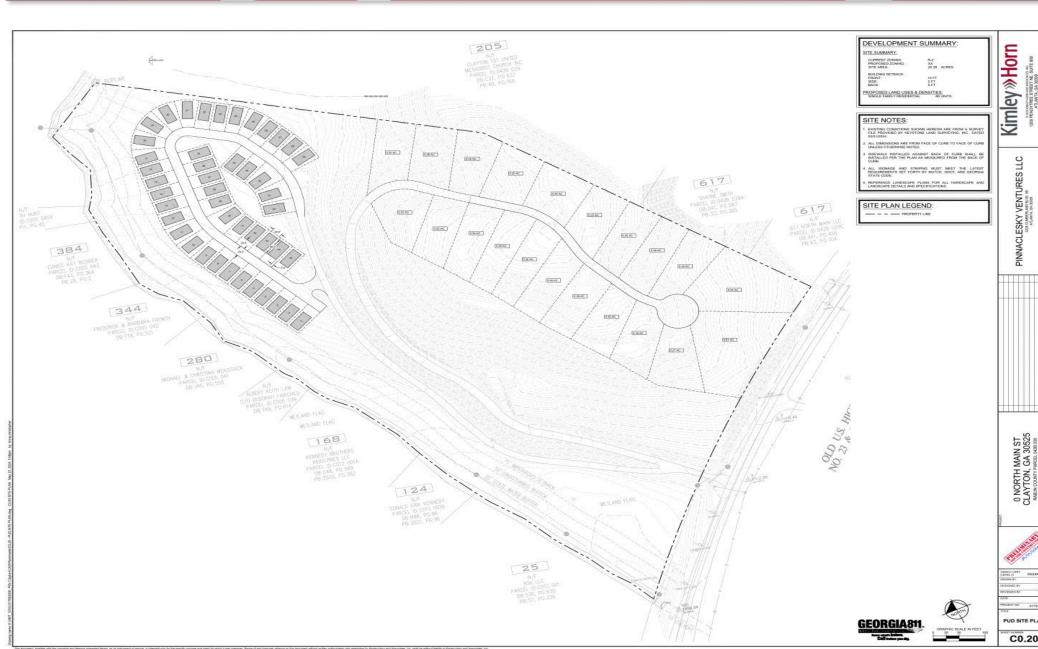
North Main Street

- Parcel IDs: 042B 030
- 20 acres
- 22,300 ADT on Hwy 441
- Proposed Site Plan: 21 single family lots .25 acres and up
- 45 cottage home lots 40 ft x 60 ft 20 ft front setback & 5 ft side & rear setbacks
- All Utilities are available
- Zone R2 (6 units to the acre) City of Clayton
- Offering Price: \$3,000,000



Proposed Site Plan







Topography Map





OFS RECEIVER SF 85 SR: 8129500077 RETRORC TRABLE WIS Now RTK DISS

TOTAL ANEA: BRITIST SQ FT, 20,968 AC CALCULATED PLAT CLOSURE: 1 FOOT IN 762,498 FEET





	Line To	able
Une #	Length	Sirection
Lt.	56.93	N38'30'05"A
1.2	44.71	N48'37'40"W
L3	55.09	N39'56'19'W
1.4	75.77	N46'06'45"N
1.5	81.06	N39'06'57"N
1.6	79.31	N46"30"51"W
1.7	100.65	841'08'52"W
LB	74,44	N3677'38'N
T8	62.12	N3303'47"N
L10	102.46	N41744'31"W
LIT	58.30	N57'31'19"W
L12	30.60	N45'35'33"N
L13	42.79	N36'52'14"W
114	30.19	952765'61"W





FILE NAME: RABUM COUNTY PARCEL #0428 030_RLTN





Property Photographs







Rough Graded Roads in Place

Property Photgraphs







Beautiful Homesite views of the Mountains

Land City of Clayton Proposed Land Use Plan Croup

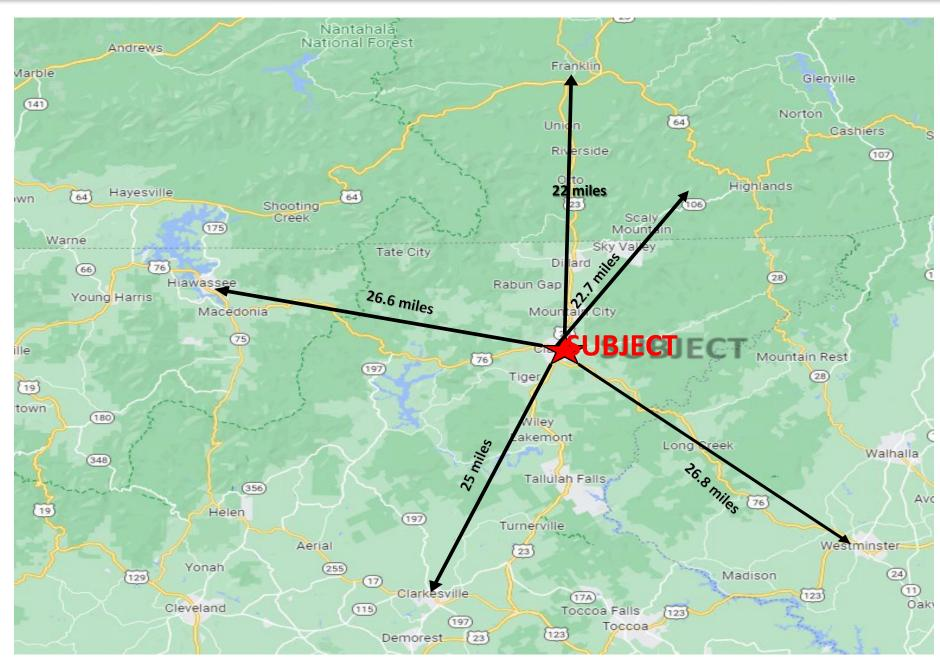






Distance Map







Area Demographics – 3 Miles





Demographic and Income Profile

N Main St, Clayton, Georgia, 30525

Ring: 3 mile radius

Prepared by Esri

Latitude: 34.87849

Longitude: -83.40088

Summary	Census 2010	Census 2020	2024		2029
Population	5,983	6,052	6,257	,	6,360
Households	2,476	2,638	2,739)	2,802
Families	1,603	1,631	1,650)	1,67
Average Household Size	2.37	2.28	2.27	,	2.2
Owner Occupied Housing Units	1,672	1,774	1,936	;	2,03
Renter Occupied Housing Units	804	864	803	;	77
Median Age	42.6	45.9	46.3	į.	46.
Trends: 2024-2029 Annual Rate	Arc	ea	State		Nationa
Population	0.33	%	0.61%		0.389
Households	0.46	%	0.86%		0.649
Families	0.31	%	0.75%		0.56
Owner HHs	0.96	%	1.32%		0.97
Median Household Income	2.51	%	3.20%		2.95
			2024		202
Households by Income		Number	Percent	Number	Perce
<\$15,000		275	10.0%	229	8.2
\$15,000 - \$24,999		202	7.4%	178	6.4
\$25,000 - \$34,999		279	10.2%	248	8.9
\$35,000 - \$49,999		253	9.2%	227	8.1
\$50,000 - \$74,999		565	20.6%	569	20.3
\$75,000 - \$99,999		399	14.6%	450	16.1
\$100,000 - \$149,999		278	10.1%	315	11.2
\$150,000 - \$199,999		215	7.8%	270	9.6
\$200,000+		274	10.0%	317	11.3



Area Demographics – 5 Miles





Demographic and Income Profile

N Main St, Clayton, Georgia, 30525 Ring: 5 mile radius Prepared by Esri

Latitude: 34.87849

Longitude: -83.40088

Summary	Census 2010	Census 2020	20	024	2029
Population	9,166	9,429	9,	808	9,998
Households	3,773	4,061	4,	223	4,321
Families	2,481	2,556	2,	590	2,630
Average Household Size	2.39	2.31	2	2.30	2.29
Owner Occupied Housing Units	2,686	2,861	3,	110	3,249
Renter Occupied Housing Units	1,087	1,200	1,	113	1,071
Median Age	43.8	47.4	2	18.0	48.1
Trends: 2024-2029 Annual Rate	Are	a	State		National
Population	0.389	%	0.61%		0.38%
Households	0.469	%	0.86%		0.64%
Families	0.319	%	0.75%		0.56%
Owner HHs	0.88	%	1.32%		0.97%
Median Household Income	2.689	%	3.20%		2.95%
			2024		2029
Households by Income		Number	Percent	Number	Percent
<\$15,000		387	9.2%	322	7.5%
\$15,000 - \$24,999		324	7.7%	284	6.6%
\$25,000 - \$34,999		422	10.0%	377	8.7%
\$35,000 - \$49,999		378	9.0%	335	7.8%
\$50,000 - \$74,999		837	19.8%	838	19.4%
\$75,000 - \$99,999		644	15.2%	711	16.5%
\$100,000 - \$149,999		442	10.5%	499	11.5%
\$150,000 - \$199,999		297	7.0%	380	8.8%
\$200,000+		492	11.7%	575	13.3%



Area Demographics – 7 Miles





Demographic and Income Profile

N Main St, Clayton, Georgia, 30525 Ring: 7 mile radius

Latitude: 34.87849

Prepared by Esri

Longitude: -83.40088

Summary	Census 2010	Census 2020	2024		202
Population	12,203	12,610	13,095		13,36
Households	4,946	5,341	5,564		5,69
Families	3,282	3,424	3,480		3,53
Average Household Size	2.41	2.34	2.32		2.3
Owner Occupied Housing Units	3,601	3,883	4,213		4,39
Renter Occupied Housing Units	1,345	1,458	1,351		1,3
Median Age	44.2	48.0	48.7		48
Trends: 2024-2029 Annual Rate	Ar	e a	State		Nation
Population	0.40	%	0.61%		0.38
Households	0.48	%	0.86%		0.64
Families	0.33	%	0.75%		0.56
Owner HHs	0.85	%	1.32%		0.97
Median Household Income	2.70	%	3.20%		2.95
			2024		20
Households by Income		Number	Percent	Number	Perc
<\$15,000		543	9.8%	452	7.9
\$15,000 - \$24,999		406	7.3%	359	6.3
\$25,000 - \$34,999		594	10.7%	538	9.4
\$35,000 - \$49,999		478	8.6%	426	7.
\$50,000 - \$74,999		1,036	18.6%	1,030	18.3
\$75,000 - \$99,999		877	15.8%	958	16.
\$100,000 - \$149,999		633	11.4%	719	12.6
\$150,000 - \$199,999		394	7.1%	513	9.0
			10.8%	703	12.3







Robert Armstrong, Associate Broker Atlanta Land Group rarmstrong@atlantalandgroup.com 404-790-6100



Mike Cahalan, Associate Broker
Atlanta Land Group
mcahalan@atlantalandgroup.com
678-429-1990